ROGERS PARK OPENESS BUSINESS

On the far north side of Chicago lies Rogers Park, a historic lakefront community comprised of the most politically, economically and socially diverse population in Chicago. In addition to some of the loveliest and most accessible beaches in the city, you'll find plenty of shopping, theater, food and live music.

ROGERS
PARK
BUSINESS
ALLIANCE

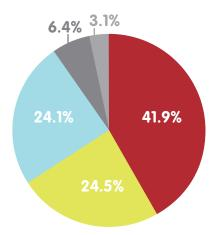
773.508.5885 1448 W. MORSE AVE. CHICAGO, IL 60626 INFO@RPBA.ORG RPBA ORG

We are looking for independent, creative, community minded business owners and entrepreneurs to serve this culturally and economically diverse neighborhood.

Take advantage of access to public transportation, top educational institutions, public Lake Michigan beaches, full recreational amenities and a diversity of businesses and people. With over 80 languages spoken by a population of 55,000, Rogers Park is full of opportunities.

Businesses in Rogers Park take advantage of street cleaning, beautification, façade rebate programs and technical assistance provided by three Special Service Areas and administered by Rogers Park Business Alliance. Community events and festivals promote local businesses and networking events strengthen connections in Rogers Park.

Let us show you around Rogers Park. Contact the Rogers Park Business Alliance for more information and a tour of our business districts.



TOTAL POPULATION 55,000

RACE & ETHNICITY

WHITE: 41.9% BLACK: 24.5%

HISPANIC OR LATINO: 24.1% ASIAN: 6.4%

OTHER: 3.1%

AGE RANGE

54% OF POPULATION IS 20-49 YEARS OLD

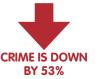
ROGERS PARK DEMOGRAPHICS

45%

EDUCATION
OF RESIDENTS HAVE BACHELOR'S DEGREES OR HIGHER

SPENDING POWER HOUSEHOLD AVAILABLE SPENDING

\$826 MILLION



CRIME

SINCE 2006, CRIME IN ROGERS PARK IS DOWN BY 53%

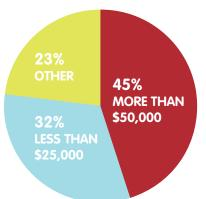
AVERAGE SQUARE FOOTAGE COMMERCIAL

\$15-\$25

70%

LEAKAGE

LEAKS 70% OF AVAILABLE SPENDING \$245 MILLION SPENT IN ROGERS PARK



MEDIAN
HOUSEHOLD INCOME
\$42,421

45% EARN MORE THAN \$50,000 32% EARN LESS THAN \$25,000 23% OTHER

TRANSPORTATION



RAIL **HOWARD CTA STATION: RED, YELLOW & PURPLE LINES**

LOYOLA, MORSE & JARVIS CTA STATIONS: RED LINE

METRA STATION:

UP-N ROGERS PARK



ZIP CAR: 10 LOCATIONS



#36 BROADWAY #96 LUNT

#151 SHERIDAN

#97 SKOKIE

#155 DEVON

#201 CENTRAL / RIDGE #205 CHICAGO / GOLF **#206 EVANSTON CIRCULATOR**

PACE ROUTES:

#215 CRAWFORD-HOWARD **#290 TOUHY**



REFERENCES: Metro Pulse 2015; International Council of Shopping Centers; American Community Survey; US Census Bureau; DNA Info 2016



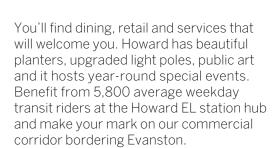
A creative hub that features theaters, artist and dance studios, music venues, public art and numerous restaurants and bars. This district is blossoming. Creative businesses are invited to add flavor to this thriving arts and entertainment district, home to the Morse EL station with 4,800 average weekday transit riders.





















Restaurants, theaters, a coffee house. ceramic studio, dog groomer, antique store and much more—all in a quaint neighborhood square. Beaches just blocks away and the Jarvis EL station with a 1,700 average weekday transit riders. Jarvis Square is a perfect location for a small community-minded business.












This business district is a thriving commercial district rooted in an urban college town that offers eclectic, vibrant and culturally enriching experiences. Flourish by making good use of the 17,000 Loyola Univezzzrsity students, faculty, and staff and 5,400 average weekday transit riders at the Loyola EL station.











This very eclectic district consists of a mix of building uses, transportation options and a diverse population of residents and business owners. Clark boasts some of the best Mexican food on the north side of Chicago, steps from the Metra station, with one of the highest ridership numbers averaging 1,500 weekday transit riders and a 24hr bus line.





















Howard Street